


Deltas



Problem: complex situations & changing domains

Focus of projects: step by step extensions (= deltas)

- delta sensors
- delta traffic areas
- delta countries
- delta environment
- delta time
- (delta networks)





>> Artificial Neural Networks require data!

What do we need?



- real world recordings & simulation
- sensors: reference + serial sensors
- **>** environment:
 - multiple towns & another country
 - different weather and lightning conditions
 - **>** ...
- 2D & 3D Annotations
- easy workflow for data management
- compliant to data protection (GDPR)





Creating Data for Deltas



Delta Sensors

Sensor Overview



12 Cameras

- 1x Reference Camera 120° 8.9MP
- 1x Wide FoV Camera 130° 2.3MP
- 9x Protocol Cameras 90° 2.3MP
- 1x Serial Camera (Bosch MPC3) 100° 2MP

5 LiDARs

- 1x Reference LiDAR 128 Layer
- 2x Protocol LiDAR 32 Layer
- 2x Serial LiDAR (Valeo Scala Mobility Kit & Innoviz One)


Other

- 2x Radar (InnoSenT 5G3)
- **1** 1x IMU



Recording Vehicle











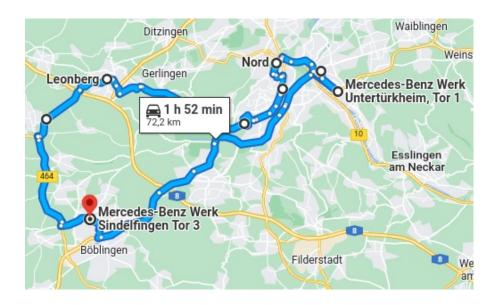
Data | The Basis for Delta Learning

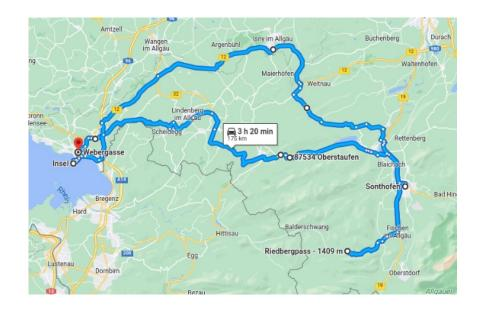


Delta Traffic Areas

Routes







Local Drive (80km, 2:00h) Sindelfingen \rightarrow Stuttgart \rightarrow Leonberg

Local Drive 2 (175km, 03:20h)

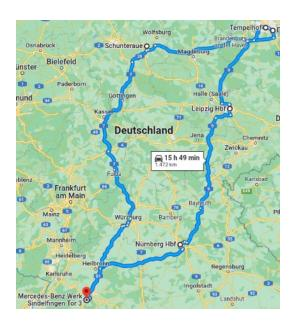
Lindau \rightarrow Oberstaufen \rightarrow Oberstaufen \rightarrow Füssen \rightarrow Riedbergpass \rightarrow Isny

Routes





Day Drive (430km, 6:30h)
Sindelfingen → Lindau → Friedrichshafen
→ Jungnau → Reutlingen



Multi Day Drive (1500km, 16:30h)

Sindelfingen \rightarrow Nürnberg \rightarrow Leipzig \rightarrow Berlin \rightarrow Braunschweig \rightarrow Würzburg

DLR Infrastructure











Data | The Basis for Delta Learning

12

DLR Infrastructure - Impressions









Delta Countries

Italy - Route

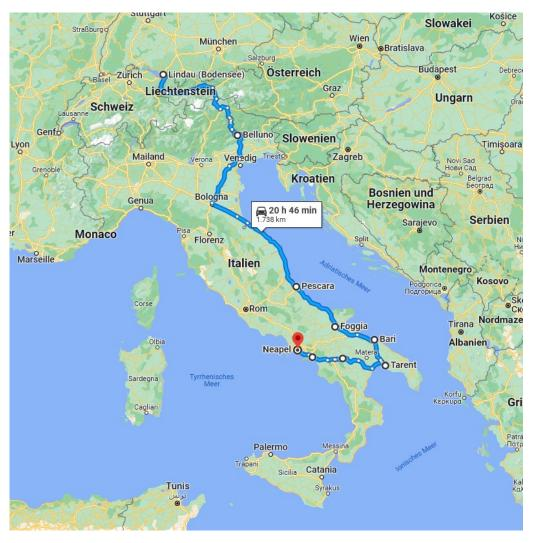


Italy Drive (2880 km, 32:46h)

 $Sterzing \rightarrow Belluno \rightarrow Bologna \rightarrow Pescara$

 \rightarrow Foggia \rightarrow Bari \rightarrow Tarent \rightarrow Salerno \rightarrow Neapel

11 days



Italy - Impressions









Data | The Basis for Delta Learning

Germany vs. Italy



Germany





Italy







Delta Environment & Delta Time

Type: Urban, Interurban & Rural









Lighting Condition: Dawn, Day, Twilight & Night











Cloudiness: Sunny, Partly Cloudy & Dull











Data | The Basis for Delta Learning

Humidity: Dry, Rain & Snow











Data | The Basis for Delta Learning

Street Surface: Asphalt, Cobblestone & Dirt Road











Special Ways: Intersections, Tunnel & Bridges











Special Cars



















Pedestrians











Highlights















Data | The Basis for Delta Learning

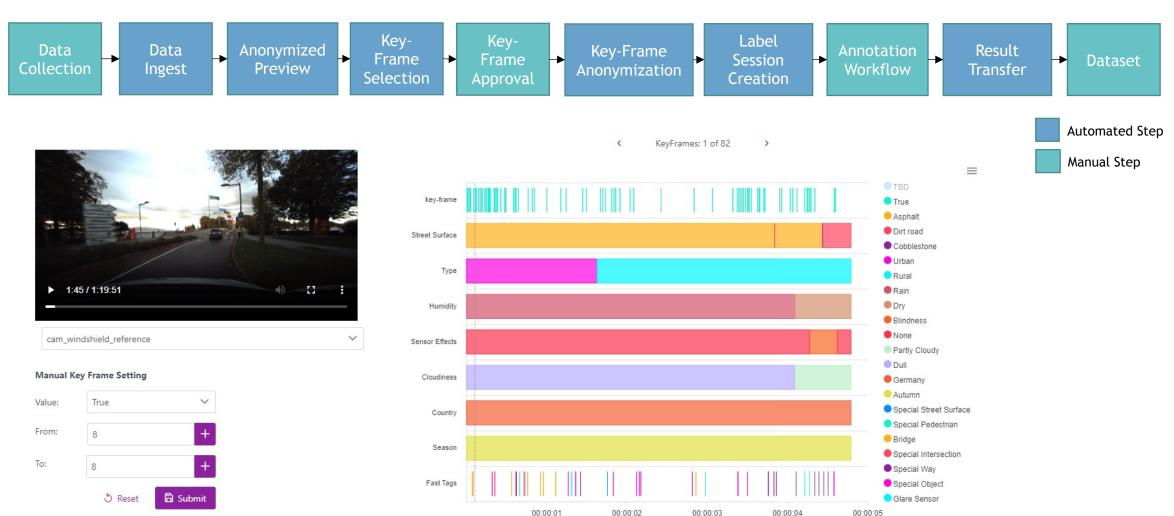


2

Annotations

Data Management & Key Frame Selection





Annotation








2D Semantic Segmentation

2D Instance Segmentation

reference: 8.9MP 120° Front-Camera

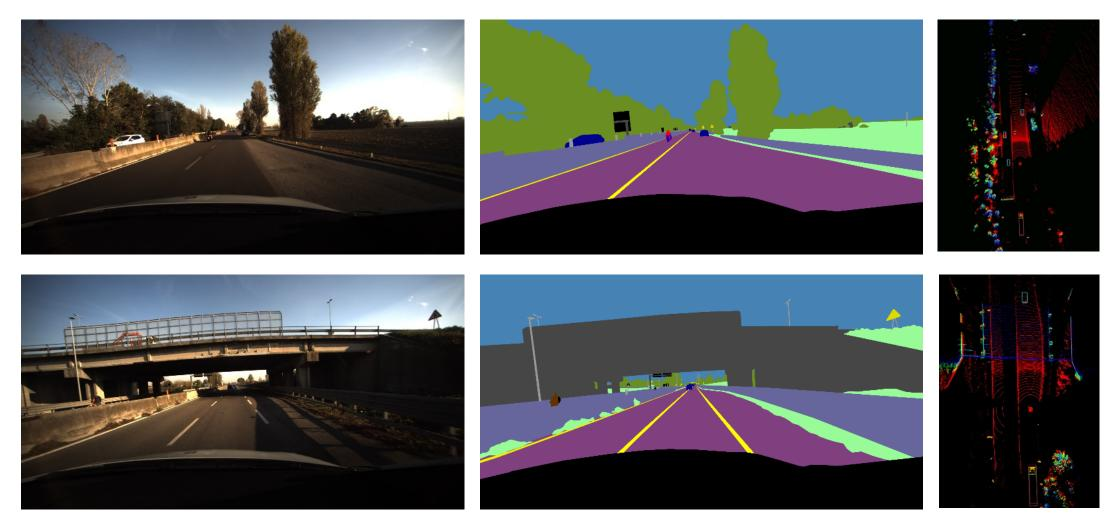


3D Bounding Box

- reference: Velodyne 128L 360°
- including velocity

Annotation





Data | The Basis for Delta Learning



3

Synthetic Data Generation

Data Generation in Carla











Data | The Basis for Delta Learning

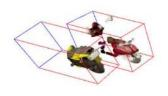
33

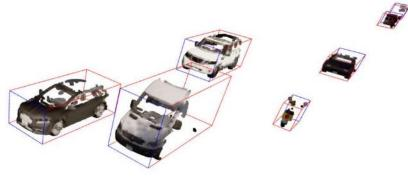
Improving Instance Segmentation in CARLA










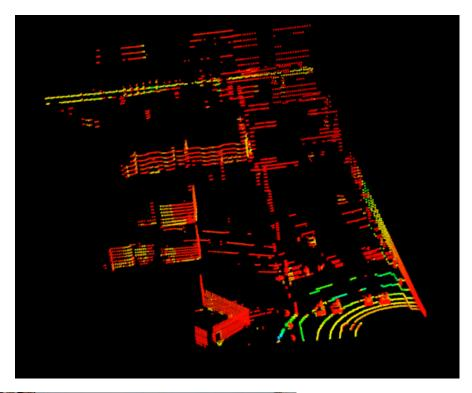




Simulation of Rotating Pulsed Lidar










Motion Capture







4

What did we get?

What did we get?



193 hours

18,000

50,000

calibrated and timestamped raw data recordings

annotated real world single frames

simulated labeled frames from CARLA

Outlook



- partners can use the data after the project ends
- huge interest to publish the dataset





Christian Witt | Valeo christian.witt@valeo.com

KI Delta Learning is a project of the KI Familie. It was initiated and developed by the VDA Leitinitiative autonomous and connected driving and is funded by the Federal Ministry for Economic Affairs and Climate Action.





www.ki-deltalearning.de 🍏 @KI_Familie in KI Familie



